

Vcal requirements for operational services

Ewa J. Kwiatkowska





Heritage Operational Paradigm

- There is a prevailing perception that operational satellite missions need only support near-real time (NRT) applications with NRT data, and that quality is not a primary driver for the data services
- With the emergence of Operational Oceanography this paradigm is increasingly outdated
- It does not fully meet the extent of actual operational user requirements
 - · NRT applications (e.g. anomaly products are often needed which require long-term time series)
 - non-NRT applications
 - · continuous data records (spanning NRT and non-NRT long-term time series)
- It can exclude some users (research-oriented users, non-NRT users, anomalies)
- It can preclude important activities from taking place (e.g. cal/val activities, reprocessings, orbital maneuvers)
 - It can lead to data of sub-optimal quality and utility



Evolving Operational Paradigm

- In the research and operations mode, operational missions must provide
 - routine and sustained data of the <u>highest possible quality</u>
 - support for operational applications and research
 - data on time-scales spanning from NRT to climate
 - services to the broad range of user needs and requirements
- Toward this goal, operational missions need to implement and maintain the necessary supporting infrastructure and scientific and technical activities



Operational Ocean Colour



- Ocean colour data users, applications and products are very diverse
- Timescales for most applications are much longer than the standard NRT operational paradigm
- The quality of operational ocean colour data is of critical importance
- Data continuity and sustainability of product delivery need to be assured

- → distribute NRT data and consistent long-term measurement time series
- → ensure state of the art calibration and algorithms
- → secure long-term programmes

Coupled ocean-atmosphere and coupled physicalbiogeochemical modelling and NWP link

air-sea heat fluxes – phytoplankton absorption, optical turbidity air-sea $\rm CO_2$ exchange – carbon flux, $\rm CO_2$ sources, sinks and transport ecosystem models

Climate

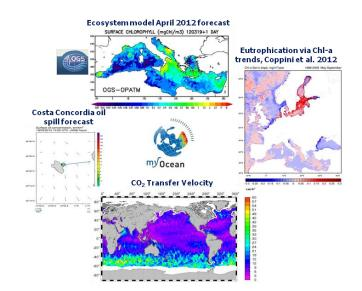
Science

Marine environment monitoring

detection and early warning of harmful algal blooms impacts of natural disasters and human activities sediment load and transport, water transparency monitoring of oil spills eutrophication

Marine resource management

fisheries management and research sustainable aquaculture tourism water resource forecasting water quality



Criticality of Vicarious Calibration for Operational Ocean Colour Data Services

- Need to assure that vcal infrastructure will meet the requirements of marine services for decades to come
- The most critical investment in field measurements to assure service quality
- One of a kind investment
- Responsibility of EO programmes
- Requires sustainable resources
- Crucial expertise and experience available

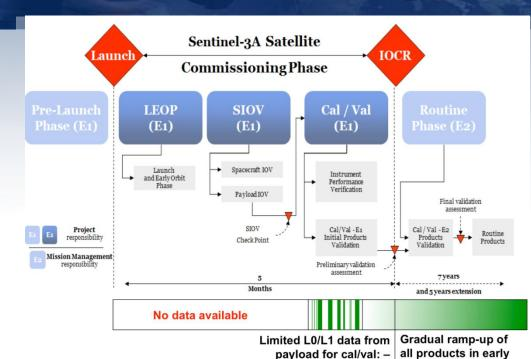
Vicarious calibration requirements need to correspond to the requirements of the mission

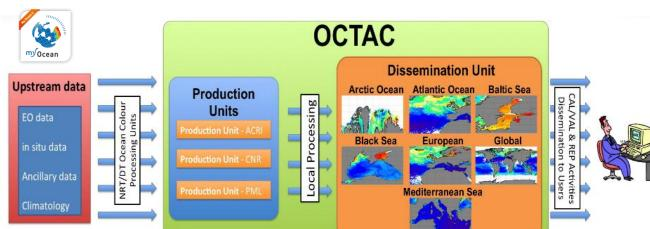
- < 5% total system uncertainty on surface reflectances (instrument and algorithms)
- instrument uncertainties: SI-traceable
- <u>algorithm uncertainties</u>: environmental conditions which are the simplest to model, marine and atmospheric
- <u>matchup uncertainties</u>: low natural variability, spatial and temporal, marine and atmospheric



Operational Constraints for Ocean Colour Services

- Additional critical considerations for operational missions:
- 1. Provision of quality ocean colour data early in the mission
- 2. Provision of <u>quality</u> ocean colour data at NRT (or in the short-term delayed mode)





systematic production and dissemination ramped-up

phase

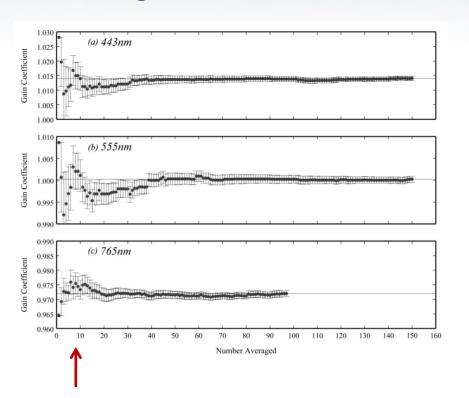
Operational services

sustained long-term, routine and uninterrupted provision of quality ocean colour satellite data for a variety of diverse and evolving applications



Vicarious Calibration early in the mission

- Vicarious calibration gains require > 2 years to converge (MOBY only)
 - standard error of gains ~ 0.1%
- Knowledge of on-orbit instrument is not complete



- Recommendations, vcal NIR and VIS
 - Methodologies
 - 2. Sites
- NIR vcal proposals for early mission:
 - spectral slope, assume Angstrom
 - 4 or more sites, or more statistics from SPG
- VIS vcal proposals for early mission:
 - inter-calibration to climatologies or contemporary missions, bio-optical models

Beginning of operational phase of the S3 mission

oligotrophic sites, NASA / CNES choices

Vicarious Calibration in support of NRT services

- Emphasis on continuous instrument calibration and characterization efforts
 - pre-launch, throughout the mission lifetime, and beyond
 - continuous mission performance monitoring
 - instant response to instrument degradation
 - reprocessings (once a year acceptable frequency for MyOcean)
 - IOCCG references: Report 13, INSITU-OCR White Paper
- Standardization of vicarious calibration

